

About IWHR

• Land Area: 3.83 km²

Contents

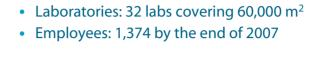
01	About IWHR	01
02	Organization	02
03	Platforms	03
04	Research Departments	04
05	Science and Technology Enterprises	11
06	International Organizations	12
07	International Exchange	15
08	Typical Projects	16

INNOVATION

PRACTICALITY

DEVOTION

DEDICATION

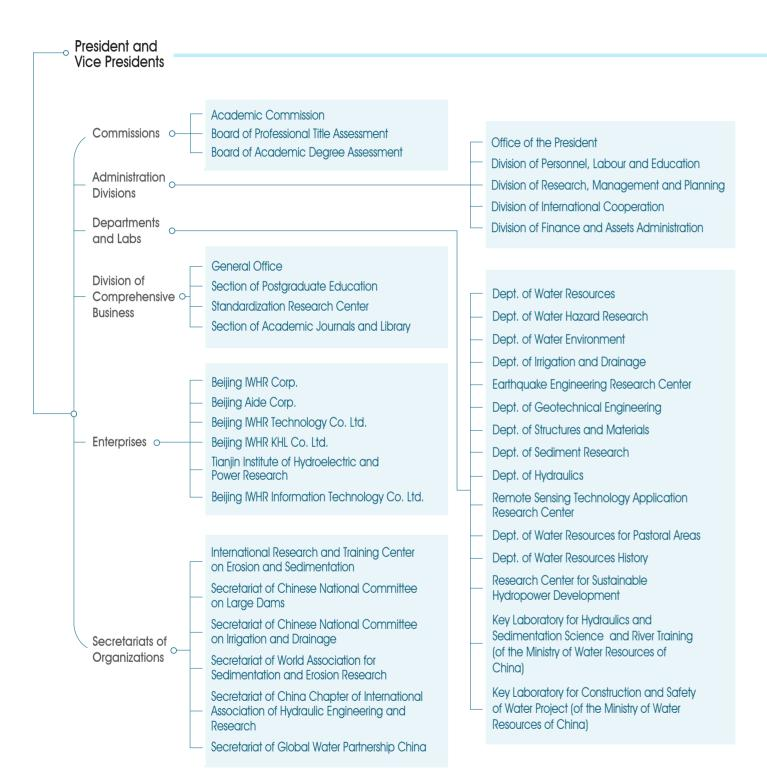




Organization

Platforms

Scientific Research Bases





Daxing Laboratory Base (Beijing)

Yanqing Laboratory Base (Beijing)





Technology Innovation Bases (Beijing)



Base of Water Resources for Pastoral Areas (Inner Mongolia)



Tianjin Institute of Hydroelectric and Power Research (Tianjin)

Since 1984, a series of research centers at national and ministerial level have been established:

- National Center of Efficient Irrigation Engineering and Technology Research-Beijing
- National Center of Agricultural Irrigation and Drainage Instrument Monitoring and Test
- National Research Center for Sustainable Hydropower Development
- Water and Soil Conservation and Ecological Engineering and Technology Research Center (of the Ministry of Water Resources of China)
- Water Resources and Water Ecology Engineering and Technology Research Center (of the Ministry of Water Resources of China)
- Grassland Water and Soil Conservation and Ecology Research Center (of the Ministry of Water Resources of China)
- Water Environment Monitoring and Assessment Research Center (of the Ministry of Water Resources of China)
- Remote Sensing Application Technology Center (of the Ministry of Water Resources of
- River Water Conservancy Annals Collection Office (of the Ministry of Water Resources of China)



水利部水工程建设与安全 重点实验室

水利部水沙科学与订词治理

重点实验室

arge Equipment



The world's largest vacuum tank (vacuum percentage: 98.7%; flow discharge: 1.0 m³/s; maximum working head: 14 m)



Advanced hydraulic machinery model universal test stand

1500-ton large-scale dynamic

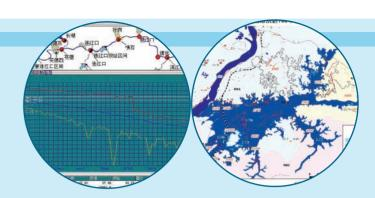


Lxj-4 450g-t geotechnical centrifuge



Dynamic experiment of Nanjing World Trade and Exhibition Center on Shaking Table

Department of Water Hazard Research





Flood forecasting and dispatching system



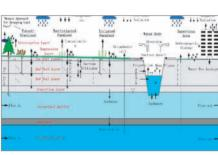
River bank protection research



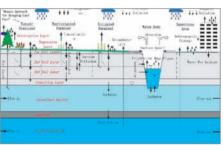
Three-dimensional sand table of nationwide river basins

4 Research Departments

epartment of Water Resources



WEP model structure Evapotranspiration distribution in the Yellow River basin from 1956 to 2000



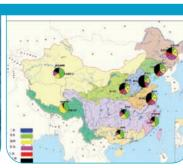
Water resources dispatching and information

ET control targets allocation in the Haihe River Basin

Department of Water Environment



Scanning electronic microscopy picture of the biological film on the surface of filter materials



Statistics of water quality nationwide



Study on the water-transfer plan aimed at improving the water environment in Taihu Lake region




GC/MS for determining organic pollutants in water

epartment of Irrigation and Drainge



arthquake Engineering Research Center

Anti-seismic experiment and computational analysis on large inverted channel of the South-to-North Water Transfer Project





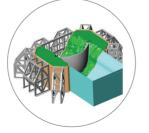
Dynamic experiment of CCTV tower model



Anti-seismic experiment of the driving mechanism of nuclear control rod



Seismic test for power facilities



Dynamic experiment of Xiluodu arch dam model

epartment of Geotechnical Engineering



AMS magnet structure experiment in 1997



Majishan ore reshipment port



3D non-linear FM analysis on the couple effects of the Xiaowan high arch dam and rock foundation

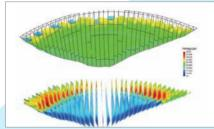


Consultancy on dam deformation control, treatment of abutment slope and water-stop design for the Hongjiadu CFRD

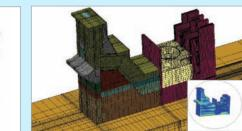


Consultancy on dam deformation control, slope and foundation treatment, and safety monitoring for the Xiaolangdi project

Department of Structures and Materials



Temperature control simulation analysis of Xiluodu arch dam



Simulation analysis of temperature stress of intake dam section and power house of Jinghong Hydropower Station



Safety monitoring information analysis system for dams of the Northeast Power Grid



Stability analysis of Ludila diversion tunnel using 3D block group stability analysis methods



Safety monitoring system for Xiaolangdi Project

Department of Sediment Research



Movable bed model test on the confluent region of Weihe and Luohe Rivers in the middle reach of Yellow River



Evolution of the Yellow River estuary



Debris flow confluence flume test

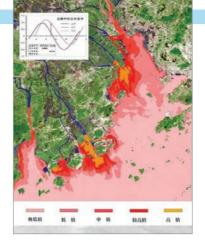


Site monitoring for wind and water induced erosion



Storm surge forecasting system for estuary and coast


Remote Sensing Technology Application Research Center



Water and sediment dynamic property analysis and remote sensing technology application in the Pearl River estuary



Dynamic remote sensing monitoring



Distribution of major landslide induced by May 12 Earthquake in Beichuan County of Sichuan Province

epartment of Hydraulics



Dam body flood discharge test of the Baihetan Hydropower Station



Flow-induced vibration test for the emergency gate of the Xiluodu water project



Fish pass model test of the Beijing Shangzhuang water sluice



Sedimentation and pollution control tes for water intakes of thermal/nuclear power stations



Sea water cooling tower

epartment of Water Resources for Pastoral Areas



Forage irrigation



蒙洼當洪区 2003 年 7 月启用后退感动走监测

Ecological restoration of grassland



Pump laboratory

2003年7月12日18时18分




Solar power station

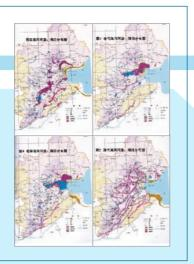
08 09

......

epartment of Water Resources History



Full view of the Yuzui Water Diversion Structure of Dujiang Weir Project after the great repairing work in 1936



Distribution of rivers and lakes of Haihe River basin respectively in Western Han Dynasty, Tang Dynasty, North Song Dynasty and Qing Dynasty



Ruins of the Ling Channel



Restoration of the Baotun historical water diversion project

Research Center on Sustainable Hydropower Research



China Hydroenergy and Electrification



Updates on Hydropower



Floating Chamber for Collecting Greenhouse Gas



In-line Greenhouse Gas Monitor



Greenhouse Gas Monitoring in the Drawdown Area of the Three Gorges Reservoir

Science and Technology Enterprises

eijing IWHR Corporation



In-situ testing of the left bank power plant of the Three Gorges Project



The completed rubber dam in Bangladesh



Hvdraulic Model Universal Test Stand



Computer monitoring system of the right-bank power station of the Three Gorges Project









Frost-break testing of asphalt concrete



GB waterstop structure and materials used in Shuibuya and Zipingpu CFRD



Construction of bituminous concrete facing of the Baoquan pumped storage project

ianjin Institute of Hydroelectric and Power Research

Tianjin Institute of Hydroelectric and Power Research (Tianjin)



International Organizations

06-International Organizations

nternational Research and Training Center on Erosion and Sedimentation (IRTCES) (since 1984)



Chinese government and UNESCO renewing agreement concerning IRTCES (Beijing, 2005)



2nd International Conference on Estuaries and Coasts (Guangzhou, 2006)



9th International Symposium on River Sedimentation (Yichang, 2004)



Publication: Sediment Research

hinese National Committee on Large Dams (CHINCOLD) (since 1974)



ICOLD's 20th Congress (Beijing, 2000)



Eight international milestone RCC projects rewarded at the 5th International Symposium on RCC Dams (Guiyang, 2007)



IWHR Vice President JIA Jinsheng was elected as ICOLD President at ICOLD's 23rd Congress (Brasilia, 2009)

hinese National Committee on Irrigation and Drainage (CNCID) (since 1980)





Hosting ICID 19th International Congress and 56th International Executive Council (Beijing, 2005)

At the 20th International Congress on Irrigation and Drainage (Lahore, 2008)

nternational Association of Hydraulic Engineering and Research China Chapter (IAHR China Chapter) (since 1993)



29th IAHR Congress (Beijing, 2001)



At the 32nd IAHR Congress (Tunis, 2007)



Executive Meeting of IAHR Asia-Pacific Chapter (Nanjing, 2008)

International Exchange

NDSU







China (GWP-China) (since 2000)



Yellow River (Zhengzhou, 2005)

Resources and Water Environment of China (Beijing, 2007)





Sanitation of China (Beijing, 2008)

Hohai University-GWP IWRM Training Course (Nanjing, 2008)



World Association of Sedimentation and Erosion Research (WASER) (since 2004)



World Association of Soil and Water Conservation (WASWAC) (since 2010)



International Hydropower Association China Chapter (IHA) (since 2010)







High-level International Forum on Water Resources and Hydropowe

World Water Forum

Singapore International Water Week








IWHR-KICT Joint Seminar

Stockholm World Water Week

China-Japan Conference on Rivers and Dams

O Typical **Projects**

IWHR has been participating in consulting, planning, designing, construcion, equipment supply and other research activities for a variety of large water resources and hydropower projects.



Three Gorges Project







Longtan Hydropower Project Constructed wetlands to improve water quality and environment



Bank protection with vegetation in rural river restoration

Xiaowan Hydropower Project



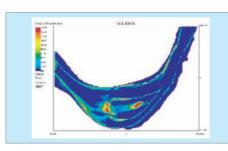


Longyangxia Hydropower Project



Tianshengqiao Hydropower Project

Ertan Hydropower Project



Spawning habitat simulation of upper Yangtze River reach



Dongjiang Hydropower Project



Riverfront landscape plan for the North Canal in Tianjin



Wanjiazhai Water Conservancy Project



IWHR as supplier of waterstop materials for Merowe Dam (Sudan, 2006-2008)



Bituminous concrete faced upper reservoir of the Baoquan Pumped-Storage Power Project



Lijiaxia Water Project





Tianhuangping Pumped-Storage Power Project





IWHR as independent consultant for Murum Hydropower Project (RCC dam) (Malaysia, 2008)



IWHR as supplier of mechanical and electrical equipment for Dakr'tih Hydropower Project (Vietnam, 2008-2013)



IWHR providing technical site service for Sonai Nadi Rubber Dam (Bangladesh, 2002)